Detail Project Report of Tree Plan





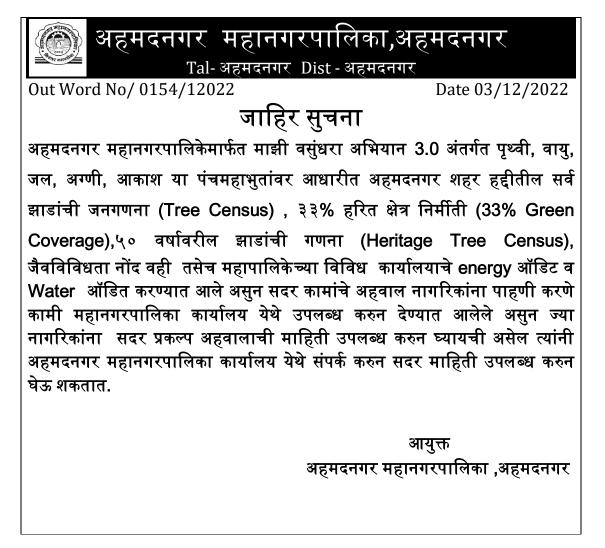


Green Coverage & Tree Plan Nov-2022



Prepared by-YOUNGMARVEL SERVICES LLP

Submitted to-AHMEDNAGAR MUNICIPAL CORPORATION





missioner Ahmednagar Corporation, Ahmednagar

	Contents	
1.	INTRODUCTION	4
2.	STUDY AREA AND DATASET	4
Desc	cription:	5
3.	METHODOLOGY - GREEN COVER MAPPING	5
Crov	vn area mapping:	6
Meth	nodology:	7
4.	RESULTS AND DISCUSSIONS	8
4.1	Crown area calculation	8
5.	Policy & Planning	11
5.1	People & Implementation	
5.2	Practice & Maintenance	11
6.	URBAN TREE CANOPY GOAL	12
RECO	OMMENDED STRATEGIES FOR THE CITY	12
1990 - A	City Action Strategies	13
Regi	ulatory Strategies	14
A A A	Public Education Strategies	15
1	Community VolunteerStrategies	16
EXIST	ING AND POSSIBLE TREE CANOPY	
		40
1	Public right-of-way	
di nationale di anti-	Commercial and industrialproperties	18
	Government and institutional land (County, State, Federal, and Non-	
	Governmental Organization Owned Land)	19
	Residentialproperties	
	Parks and openspaces	20
CONC	CLUSIONS	20
Annex	xures	21
Appe	endix A –Proposed Costs	21
	exure-2 Trees withits importance	
	exure3:NativeTrees	
Anne	exure4:TreespeciessuggestedforRoadsideandIndustrialPremises	39

Contents

Annexure5:TreespeciessuitableforPark 40	
Annexure6:TreespeciessuitableforGovernmentandPrivatePremises	

1. INTRODUCTION

Tree cover in urban areas around the world, is declining and inflexible cover is increasing due to the demand of the land for development Forest Survey of India (FSI) has been assessing country's forest cover since the 1980's using data from remote sensing satellites on a two-year cycle. Due to a substantial number of trees tree cover is not captured by the Satellite data and reported as tree cover for the first time in 2001 assessment. The planned development of Municipal Corporation present a clean and green with trees, plants, lakes and parks and towns in Chennai. It is growing at fast pace in terms of urbanization, technology, infrastructure, and environment. The pace of urbanization is harmfully affecting the green cover in the urban areas. Trees provide numerous Environmental, Social and Economic benefits to people and their services in maintaining environment are been universally accepted. The tree canopies shows moderate temperature, provide shade to building, area of sidewalk, streets and reduce pollution. Urban areas Kuhelmeister, G., 1998 can comprises large variety of green spaces, such as Parks/ gardens green space near institution, Industrial area green spaces (Heinze, J., 2011), and private green spaces (Boone et al, 2010). It includes woodlands, farm lands, public gardens and play areas. Green spaces play a major role in urban areas through their environmental, aesthetic, social and economic contributions to residents' health and wellbeing (Cavanagh et al. 2009). (e.g.Faryadi and Taheri, 2009). In order to design an appropriate urban green cover assessment, spatial features must be evaluated. An attempt is carried out in this studyto map the status of green coverage land use and land cover of the Ahmednagar Municipal Corporation area using high resolution satellite data. In order to achieve the goal, high resolution satellite data, were used to analyses the spatial pattern of land cover change in the area and the future growth was modelled by applying CA-Markov model. Spatial features like Point feature and polygon features were demarcated from imagery. Individual trees, group of trees, bushes, building area (covering both residential/industrial area), water bodies (lakes, ponds, reservoir, streams, rivers etc. parks and temples has been considered detect the land consumption rate and the changes that have taken place particularly in their built-up area.

2. STUDY AREA AND DATASET

GIS datasets are common data sources used for geo processing and are useful for automated data processing and GIS analysis. Datasets are used as inputs, and new datasets are derived as results for various geo processing tools. Geo processing helps you to automate many tasks as a series of operations so they can be run as a single step. This helps to create a repeatable, well-documented data processing workflow. Users also work with Arc GIS datasets to perform spatial analysis. Visual interpretation plays a major role in delineating spatial features of the earth by a geospatial expert. It can be concluded that, green space planning could be an essential component of any urban development.

Sufficiently large and protected greenspaces reduce the impact of human activities on climate. The ecosystem services provided by the urban greenspaces help the city in general and its citizens to adapt to the adverse effects of climate changeand disasters.

Description:

To what extent is the city developing and increasing its green cover. Green Cover, defined as natural or planted vegetation covering a certain area of terrain, functioning as protection against soil erosion, protecting the fauna, and balancing the temperature. For the purpose of this indicator, green areas are defined asman-made city level and zonal/ district level greens; and reserved/ protected areas as per MoHUA's Green Guidelines, 2014 and protected areas under the Wildlife Protection Act, 1972.

3. METHODOLOGY - GREEN COVER MAPPING

Tree cover means the area covered by crown of trees that is too small to be delineated by digital interpretation of remote sensing data at 1:50,000 scales used for forest cover assessment. India's National Forest Policy aims at maintaining 33 percent of country's geographical area under forest and tree cover. (http://www.fsi.nic.in/sfr2003/treecover.pdf). The present assessment of forest cover, carried out by digital processing of Google Image, includes forests and tree crops having 10 percent or more canopy density and with an area of more than 1.0 ha. The tree cover comprises of small patches of trees in plantations and woodlots, or scattered trees on farms, homesteads and urban areas, or trees along linear features, such as roads, canals, bunds, etc. has been estimated by mainly using field inventory methods. Boundary of the grouped trees was demarcated spatially and its spatial extension has been calculated. From Ground truth information, the tree diameter is identified. Number of trees within the spatial extent can be attained by aggregating the trees diameter to total demarcated area. Tree Cover in the urban areas should be treated as important and essential constituent of urban infrastructure. Estimation of tree population and tree cover in urban area and publication of a report on the status of tree cover in Jurisdiction of Municipal Corporation shall be of immense use for developing appropriate action plan to improve tree cover for all urban areas.

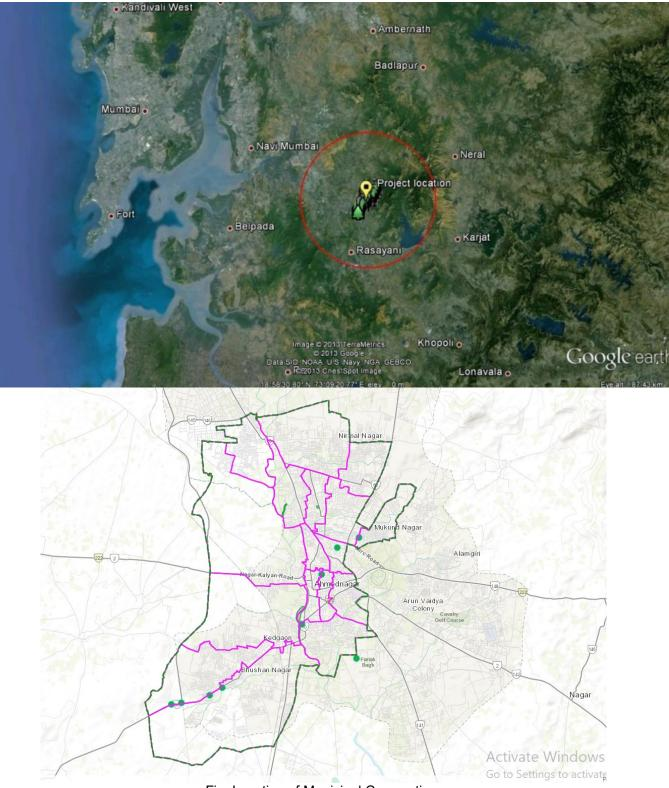


Fig. Location of Municipal Corporation

Crown area mapping:-

Crown area is the area covered by the living branches and foliage of trees. It is often expressed as a percentage of total land area. Crown area is estimated using Sky camera in the real field conditions. In our work, data helps to find the crown diameter of individual tree. It is well known fact the gaps of the trees will not counted as crown area, which is eliminated in the shape file. Average crown spread is one of the parameters commonly measured as part of various champion tree programs and documentation efforts. Other commonly used parameters, outlined in Tree measurement, include height, girth, and volume. Methodology of Tree height measurement, Tree girth measurement, and Tree volume measurement are presented in the links herein.

Methodology:-

Data available on area of urban greens can be analyzed from satellite imagery. Recent imagery can be procured from the state or National Remote Sensing Centre (NRSC). Baseline year: 2019. Comparative analysis using the formula given below on a yearly basis will help to understand the increase/decrease over time. This data is also being reported by cities for the Ease of Living Index and may be sourced from there

Formula:

Formula:

Green Cover in sq.km /Municipal Corporation area in sq.km x 100 Green Cover in sq.km Unit: %

Unit: %

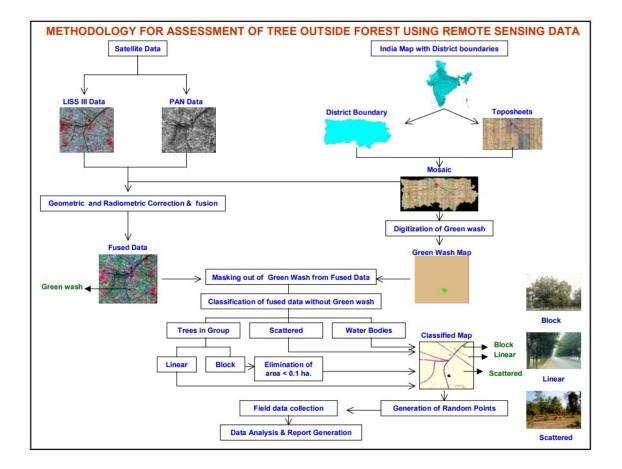


Fig. Flow chart of methodology of Tree Cover mapping

4. RESULTS AND DISCUSSIONS

It is clear from the visual interpretation that urban and built up has increased significantly based on the assessment. The accuracy assessment will help in validating green coverage area. The estimation of total number of trees in Municipal Corporation is shown in Table-1. The interpreted results of percentage of urban green area assessment is shown in Table-2. Municipal Corporation boundary covers total area of 80 Sq.km in which minimum area is occupied with temple area and maximum area occupied with Farm Land followed by City, buildings. Spatial features like Point feature and polygon features were distinguished from imagery. Individual trees, group of trees, bushes, City area (covering bothresidential/industrial area), water bodies (lakes, ponds, reservoir, streams, rivers etc. parks and temples has been considered. In general, trees on the road side are mentioned as avenue trees. These trees are seen as individual trees on the image as shown Figure. In the case of large grouping of trees, trees were grouped based on their shape and distribution density categorized as either sparse or high dense. In dense region, a composite map is shown with dense grouping of trees.

4.1 Crown area calculation

Crown spread is taken independent of trunk position. Spread should be measured to the tips of the limbs, not to "notches" in the crown shape, and at approximately right angles from each other according to equation (1)

Average crown spread = (longest spread + longest cross spread)/2(1)

With the increased availability of high-resolution air photos, crowns of individual trees can be distinguished providing another option for measuring crown spread. The latitude and longitude of the tree can be read directly from Google Earth. Google Earth itself includes a ruler tool that can be used to measure diameters or spokes across the crown of the tree. Alternatively the crown area can be measured and crown spread calculated from that value. Easy Acreage V1.0 (demo version) http://www.wildsoft.org / 2013 is a Google Earth area measurement tool that calculates the area of any shape outlined on the Google Earth display. Outline the edge of the trees canopy, following the branches and hollows around the canopy perimeter, including any enclosed hollows within the canopy outline and read the area provided by Easy Acreage. Average crown spread can be determined with a simple formula in equation (2).

Crown spread =
$$2(area/\pi)^{\frac{1}{2}}$$
 (2)

Here area is taken as the

$$TA = \frac{T_{CRA} - T_{NT}}{\prod \times R^{2}}$$
(3) taken as

area of an equivalent circle.

Where TA = Total tree area, TCRA = Total crown area NT = Number of trees.

The total area of Municipal Corporation comprises of 80 Sq.km. Authority map has been used for deriving boundary. Layers were derived imagery based on themes.

During the path of the mapping techniques, area of buildings as view from space a minimum size of 2m*2m size can be mapped. Larger buildings could be spatially mapped in a convenient manner. From the analysis, a strategy of an eight percent cover from the obtained cover is employed to get the actual crown cover from the total area. Each tree area is calculated, assuming area is the area of an equivalent circle (circle area= $\prod r 2$). Approximately Circle Radius value was taken as 3m and each tree area is (3.14*3*3) calculated by total number of trees from total crown area divided by each tree area is shown in equation (3).

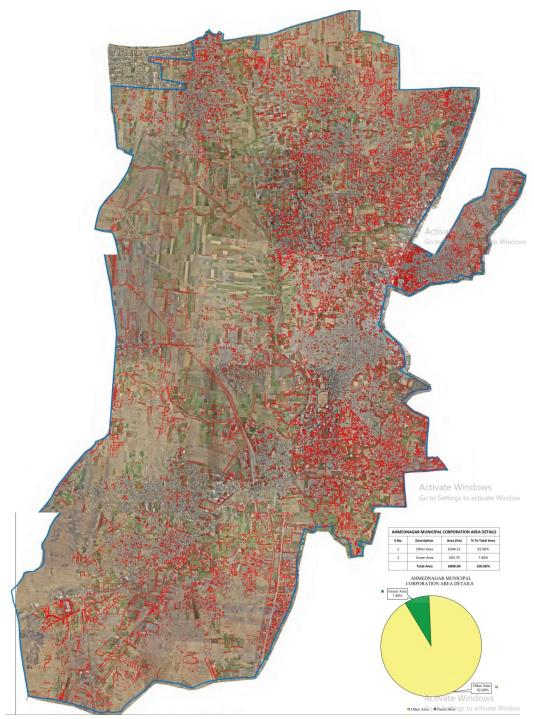


Fig. Green Mappingand open land

The map scale has been fixed to 1:10000 scales in order to obtain maximum features with precise accuracy. Mapping of individual buildings have been shown in the

Name of Municipal Corporation	Total area Sq.km	Total area of Green Cover Sq.km	Total area of Open Land Sq.km	% of Green Cover	Number of trees in Municipal Corporation
Ahmednagar	80	16.461	12.614	7.40%	115000

5. Policy & Planning

- Acquire an up to date and complete assessment of Tree canopy. Using available services provided through 100RC partnerships, India can gather and analyze data as well as make a tool for Urban forest planning. This also needs to be planned and budgeted for on a recurring 5-year cycle.
- Update the comprehensive Urban Reforestation Master Plan. All pertinent municipal departments must collaborate and devise a master plan for maintaining and enhancing India's Urbanforest.
- **Create a tree ordinance.** A more detailed and extensive ordinance for maintaining and protecting India's Urban forest is necessary to uphold the Urban Forest MasterPlan.
- Acknowledge trees as public service providers in Revised Ordinances of India. Trees must have the same rights as public utilities as they provide the public with similar services and benefits.

5.1People & Implementation

- Budget for and hire Community Foresters, Nursery Workers, and Landscape Architects. An interface between the City and community is needed to implement an Urban Forest Master Plan, as well as, plant growers, and more support for internal City coordination on project design and projectreview.
- **Recruit and train volunteers.** As the City does not have staff to maintain all newly planted trees under this initiative, neighborhood champions must be identified and equipped with the skills and tools to maintain the trees in their neighborhood.

5.2Practice & Maintenance

- **Trees and streets.** Trees are an integral component of Complete Streets, therefore streets should be designed with accommodation for healthy shade trees.
- **Trees and stormwater.** Trees can and should be utilized as tools for managing stormwater.

Trees and private property. An incentive program or credit on the future stormwater fee would be beneficial for addressing the challenge of getting trees planted and maintained on privateproperty.

6. URBAN TREE CANOPY GOAL

The City has developed a vision statement to guide the development of goals, objectives, and implementation strategies. The vision statement is a short focused statement about how and why trees are important to the community now and into the future. It provides an image of what the community wants to look like in the future and how it wants to function. The City strives to accomplish the goal of increasing the Urban tree canopy to 35% by 2035.

Tree Canopy Assessment was conducted in Nov-2022 and a change detection analysis was completed in Dec-2022 Neither study covered all communities (i.e., "Urban canopy" goal)—see Figure 3. Through the City's participation in the Majhi Vasundhara Abhiyan3.0, Gram sevak leading the effort to update and expand our Tree Canopy Assessment to better inform the strategies and actions to plan for and progress with the tree goals as defined above. The following describes near- and long-term actions and recommendations for the City to progress on its Urban forestry commitments.

Residents envision India as a City where:

• Trees are valued, nurtured, integral, diverse, attractive, and functional. Trees are everywhere. Trees are older, bigger, representative of the future, and an integral part of the planning process.

• Trees provide habitat for wildlife and a connection to and an understanding of nature. They are a path for a future. They provide shade, beauty, color, and a sense of place / community, character / shape to the community, recreational and tourism opportunities, education, and a sense of pride. They also provide food and the benefits of reduced stormwater and energy consumption.

• Trees help us celebrate nature, transform communities, and connect generations by passing continued appreciation of nature to the next generation.

RECOMMENDED STRATEGIES FOR THE CITY

The following strategies are within the categories of City Action, Regulatory, Public Education, and Community Volunteer.

Internal collaboration and coordination are important for the success of these efforts. City Departments need to internalize that the tree goals are not government or private organisation goals, but that they are the Gram Sevak's and City's tree goals. This requires consistent messaging and conversations to influence business-as-usual work with respect to the Urban forest. CCSR can be involve that will lead these discussions through the development of department reporting systems with involved departments to produce monthly information for the City Administration.

Additionally, it is critical that existing rules and regulations that should result in the planting of trees be adhered to, and that if and when a City agency's actions result in the removal of a City tree due to contracts including road rehabilitation, sidewalk reconstructionor otherwise, that at least one tree is replanted in the vicinity of the removed tree.

If we continue to allow trees to lose out to other real and/or perceived infrastructure and community planning and design conflicts, we will all lose out with respect to environmental and community quality and health.

Tity Action Strategies

- Identify and prioritize areas for tree planting and prepare a schedule.
 - The City should identify priority areas for tree planting so as to maximize benefits from the resources invested. The City should establish criteria for selecting those sites and indicators to measure their success. These criteria and indicators can be based on specific objectives such as environmental protection, economic development, aesthetic identity or social enhancement.
 - ✓ The City should also be careful about planting the right trees in the right place to optimize their prospect of success. The wrong tree in the wrong place is almost a guaranteed failure. Tree species should be selected on the basis of the nature of the site, the area available, the intended use and the intensity of the use. However, the City should also work to identify opportunities to make more room for trees where there is excessive or unused paved areas, creating new spaces for "right tree, right place." Cost issues are equally important while selecting the appropriate species. Both onetime costs of planting trees and long term maintenance costs should be considered while making such decisions. Since the success of these programs largely depends on the maintenance of trees after they areplanted, the City should prepare a schedule for planting as well as regular maintenance of trees.
- Prioritize budget
 - ✓ An Urban Tree Canopy Program makes economic sense and should have a strong financial footing. With the ability to quantify the environmental, social and economic benefits and the ability to express those benefits in dollar amounts, it is easier to compare the benefits of Urban trees against cost. With increasing use of green infrastructure concepts, and

recognizing the services provide by trees as described earlier, it is easier to view the investment in an Urban tree program as comparable to any other infrastructure investment such as roads and waste water facilities.

- ✓ The City should prioritize the budget for the Urban Tree Canopy Program. The City can use the above arguments to secure more funds. An Urban Tree Canopy program will probably always rely on the general funds; however there are other options available that can provide additional revenue streams. For example a tree-related fee can be established under development fees to support tree programs in newly developing areas of the City.
- Establish clear line of responsibilities
 - ✓ A successful Urban Tree Canopy Program requires coordination between different departments. Trees planted today will continue to grow for years to come and probably outlive the people who planted them. For the program to really work, a clear line of responsibility should be established among departments and among positions within a department for planting, caring and ongoing maintenance of trees. While assigning responsibilities, it is important to ensure that the office has qualified personnel and adequate resources to carry out assigned functions. Since it requires the involvement of many departments, one department can lead the program and coordinate with all the supportingdepartments.



Regulatory Strategies

- Establish a tree ordinanceto:
 - The City should consolidate disparate tree-related ordinances into one chapter and incorporate the use of trees and shrubs for stormwater management while providing for, maintaining, or improving existing tree canopy.
- Include in the new Tree Ordinance, a section on Urban Tree Canopy to establish appropriate tree canopy requirements for parkinglots.
 - ✓ The City should adopt a tree ordinance that will include the tree canopy requirements for parking lots. This requirement should be targeted towards large parking lots. Small parking lots may be exempted. A sliding scale should be used to require a higher percentage of shaded areas for largerlots.
 - Amend the subdivision regulation to include forest and tree protection measures for new development on green fields when establishing areas for stormwatermanagement.
 - ✓ The City should require a certain percentage of the site to be set aside to be preserved as open space. These open spaces should also

comply with the tree canopy requirements. The percentage of the site dedicated for open space should be determined on the basis of the zoning category of the site and the type of development proposed. The City should offer higher densities for clustering and preserving larger areas as open space.

- Amend subdivision regulations to include numeric tree canopy requirement for each type of street in newdevelopments.
 - ✓ Rather than trying to get trees planted after the streets have been built, tree canopy should be planned early in the process for newstreets.
 - ✓ Subdivision regulations should require a certain percent of tree canopy for each type of street in the new development. To support the tree canopy requirements, develop street standards accordingly to provide room for tree planting. Also, encourage alternative street design to accommodate more trees than required by theregulation.
 - ✓ Require newly developed sites to set aside open space for stormwater management and to support treecanopy.
 - ✓ Develop street and sidewalk standards to ensure space required for treeplanting.
 - ✓ Encourage alternative street design in order to accommodate a larger number oftrees.
 - ✓ Include tree, landscaping, and vegetation buffering requirements in the checklist used for the final site plan approval process.
 - ✓ Require a tree protection management plan prior to preliminary plan approval that will include proper methods to protect and reduce impact on trees from site planning and construction.

Tublic Education Strategies

- Develop a resource guidebook and publish it online. The resource guidebook will provide tree selection, planting, and proper maintenance guidance with illustrations and publish it online. The guidebook shouldinclude:
 - ✓ Types of native species and their characteristics;
 - ✓ Lists of invasive species in thearea;
 - ✓ Tree selections for specificareas;
 - ✓ Tree canopy requirements from the Zoning Code and Subdivision Regulation, if applicable; where to plant and where not to. (e.g. at driveway/roads, within certain distance from road intersections, in front yards if above a certain height, within a certain distance of utilities);and
 - ✓ Guidance for strategic tree planting to provide energy savings, visual screening and to act as noisebarriers.

- Partner with local schools and colleges to educate schoolchildren.
 - Recognize schools and colleges that effectively manage their trees and help the City to meet its Urban tree canopy goals. The program strives to engage college students by providing service oriented learning opportunities on campus and communities outside campus through community forestry efforts. The City can establish a relationship with such programs to co-sponsor such activities and programs.
 - ✓ Directly involve students in tree related activities and recognize them. Engaging children in tree canopy activities increases their understanding of benefits of trees and helps them get involved in community tree programs. The potential partners are all the elementary, middle, and high schools inIndia.
- Promote the notion of greeninfrastructure.
 - ✓ Green Infrastructure is the interconnected network of green spaces that conserve natural ecosystem values and functions and provide associated benefits to human populations. The concept of green infrastructure is getting popular and many local and state governments have started acknowledging them in their variousplans.
 - ✓ Descriptions of existing conditions in such element should reflect an understanding of various benefits provided by the green infrastructure such as improved stormwater management and waterquality.
 - Reflect on the benefits through other elements of the comprehensive plan with appropriate links to the one element that ultimately pulls it all together (i.e.: roadside trees can be discussed in the transportation element with a link to the green infrastructure element). The City should include this component and link it to other elements such as land use, transportation, and energyconservation.

Tommunity VolunteerStrategies

- Develop a program to provide free or low cost trees tohome-owners.
 - ✓ The program would provide education and financial incentives for growing trees on private properties. The program emphasizes citizens' participation as an important element of the program's success. It is a public-private partnership between the State, local nurseries and garden centers, and the local homeowners to encourage planting new trees on private residentialland.
- Promote a reward program to publicize correct tree planting and maintenance.
 - ✓ Rewarding property owners and businesses for the work well done is a popular incentive. The City should encourage and reward its residents

and businesses for good tree care through a program.

✓ A tree's score is based on the circumference, height, and crown spread. An applicant can determine the score him/herself based on the instructions provided. After determining the score, the Community Forester is contacted. If the tree is larger than the average trees of the same species, it is registered as a Champion Tree. Owners of the tree in the register are awarded with acertificate.

EXISTING AND POSSIBLE TREE CANOPY

The first step in formulating a Strategic Implementation Plan for Urban Tree Canopy is to measure the existing tree canopy. Additionally, conducting a tree inventory is very helpful in determining the number of publicly owned trees, planning for new trees, and tracking their maintenance needs. However, an inventory alone might provide little information about the effect on the overall tree canopy goal of the City, and it will not account for the benefits provided by trees on privately ownedland.

Name of Municipal Corporation	Total area Sq.km	Total area of Green Cover Sq.km	Total area of Open Land Sq.km	% of Green Cover	Number of trees in Municipal Corporation
Ahmednagar	80	16.461	12.614	7.40%	115000

The City will focus on the following five areas to increase tree canopy coverage:

nublic right-of-way

Planting street trees can make for a pleasant, comfortable, healthy, and safe walking experience. Street trees serve as filters for noise and pollution from the vehicular traffic. Trees not only provide a safe and pleasant walking environment for pedestrians, they also provide shade for vehicles parked onstreets.

Street trees help create a sense of place and add to the beauty of the City. Trees' color, texture against the Urban background, pattern of light and shade, and utilitarian aspect make a unique impression on the minds of people. That impression becomes the identity of that Urban space. Lastly, trees are identified as integral to the achievement of our Complete Streets ordinance.

Tommercial and industrial properties

It is very important to educate business owners in the area about the economic benefits of trees in commercial and industrial areas. Large trees along a retail strip make the area more inviting which generates more business. Studies of public perception show that customers will spend, on average, 11% more time and money in a well-treed business area. Trees provide more innovative business opportunities by making outside space suitable for dining, walkup window purchases, anddisplays. Year-round activities are more attractive as surrounding temperature is stabilized in

areas with trees. As mentioned earlier, trees also help cut energy bills; they make parking areas more pleasing by providing shade; and they reduce glare during hot summer days. Trees also reduce stormwater management costs to property owners. In addition to these benefits some businesses may have a direct stake in Urban forestry as a function of their own service such as nurseries, home and garden suppliers, and tree careproviders.

Continuing support of the business community is important not only for tree planting and long-term care and maintenance of trees in commercial areasbutthesecommunitymemberscanbepowerfulcontributorstothe

Urban tree canopy through financial support. The City should initiate an education program targeting business owners and explain the economic benefits of trees and how they influence business activities.

Government and institutional land (County, State, Federal, and Non-Governmental Organization Owned Land)

Government land, institutional land, and other tax exempt properties provide ample opportunities for increasing the Urban tree canopy. As these parcels are usually larger in size and in some cases are under government control, there are opportunities for the City to directly engage in a large-scale tree canopy initiative.

The City can coordinate with institutions as potential partners such as University of Hawai'i at Mānoa, who in turn can also support advocacy and education efforts. Potential partners include hospitals, universities, schools, and otherinstitutions.

Residential properties

The development regulations affecting private properties alone cannot be as effective because these regulations deal largely with preservation and planting, but not with long-term maintenance. Continuing support from home owners and owners associations is vital to the success of an Urban tree canopy program.

The City should focus on educating homeowners and residents of the benefits of trees and provide incentives for planting and maintenance of the trees. A comprehensive resource guidebook should be developed that will provide information pertaining to tree selection, planting, and proper maintenance of trees including strategic tree planting to reduce energy consumption.

Residents' participation can be encouraged through volunteer involvement and stewardship programs, as well as, potential credits toward the future stormwater fee.

Parks and openspaces

Trees can be used for active or passive recreation. As the City has full control over public parks and open space, implementing programs related to tree conservation and increases in tree canopy can be effective.

The recreational and social values of parks are well-known. To add to the list of benefits of parks, City area can be used as open classrooms to educate people about the different species of trees, planting, and maintenance techniques.

CONCLUSIONS

A Green space assessment study has been carried out to measure the existing green spaces in Ahmednagar Municipal Corporation, Ahmednagar quantitatively and to identify sites to create new green spaces in order to upraise the green spaces for the minimum required value recommended by WHO (i.e. 9.5 m2/ person). The amount of green spaces identified and the Open Lands /sites to create green spaces, in order to enhance the environmental quality of the city based on WHO standards.

Annexures Appendix A – Proposed Costs

Description	Qty	Unit Cost/ month	Annual Cost
SALARIES		month	
One (1) Park Ground Improvement Supervisor II (Community Forester II Position)	1	10,500	126000
Three (3) Nursery Worker I	3	9,000	324000
	ΤΟΤΑΙ	SALARIES	450000
Other EXPENSE			
Additional plants for in- house planting HS	50000	250	12500000
Plants for giveaways to non- profits and public (1 gal)	12500	250	3125000
Plants for giveaways to non- profitsand public (4 in)	10500	120	1260000
Tree Gard	50000	25	1250000
Contract planting	25500	30	765000
* Additional plants for in- house planting HBG	200	75	15000
Additional nursery supplies; media,pots, fertilizer, etc.	misc.	misc.	1,20,000
Additional field supplies; stakes, ties, fertilizer, etc.	misc.	misc.	1,30,000
	ΤΟΤΑΙ	CURR EXP	19165000
	GRA	19615000	

Reference for Green Area/ Tree Plantation Calculation: -

	ForGreenarea:						
Reference	Description	Length	Width	Quantity	Unit	Rate	Amount
CPWDDSR Horticultu reandLand scaping,20 18 Item2.10.1 page216	Grassing with selection No. 1 grassincluding watering and maintenance ofthelawnfor60daysormoret illthegrassforms a thick lawn, free from weeds andfit for mowing including supplying goodearth, if needed (the grass and earth shallbepaidforseparately).2. 10.1Inrows5 cmapartinbothdirections	1063.0	1	1062	sqm	15.5	16461.00
CPWDDSR Horticultu reandLand scaping,20 18 Item7.5page 341	SupplyandstackingofAzadir achtaindica(Neem) plant of height 120130cm in bigpolybagofsize25 cmas perdirection of theofficer-in-charge			106	no.	65	6890.00
						TotalAmo unt	23351.00

Annexure-2 Treeswithits	importance
-------------------------	------------

S. N.	LocalName	Aesthetic	Ecological	Economic
1	Acaciahorrida		Deciduous	Avenuetree
2	Acacialeucophloea		Deciduous	
3	Acaciamangium	Cultivated ingarden& avenue	Usedingreenbelt	Avenuetree
4	Agasti	Gardenplant	Deciduous	Timber & Tanninyielding plant
5	Ain		Deciduous	Timberyielding & Medicinalplant
6	Akashneem	Cultivatedin garden	Semievergreen	Volatile oil,paper industry
7	AlbiziaLucidior	Cultivatedin garden	Deciduous	Avenuetree
8	Allspice tree	Cultivatedin garden	Evergreen	Used asspice
9	Alstoniamacrophylla	Cultivatedin garden	Evergreen	MedicinalPlant
10	Alu		Evergreen	Fruitsareedible
11	Amba	Cultivated plant	Evergreen	Importantcommercial fruit
12	Ambada		Deciduous	Timberyieldingplant
13	Anjir	Cultivated inorchard	Evergreen	Importantdryfruit
14	Ankul		Evergreen	Medicinal
15	Apta	Cultivatedin garden	Evergreen	Barkmedicinal
16	Arjun		Deciduous	Barkmedicinal
17	Asana	Avenue	Deciduous	Fruitsareedible
18	Ashok	Gardenplant	Evergreen	Ornamental,medicinal bark
19	Asupalav(D)	Avenue	Evergreen	Ornamental
20	Asupalav(M)	Avenue	Evergreen	Ornamental
21	Asupalav(S)	Avenue	Evergreen	Ornamental
22	Atrun		Deciduous	Fruitsedible
23	Australianbabhul	Avenue	Evergreen	Avenuetree
24	Avla	Cultivatedin garden	Deciduous	Medicinalfruits, VitaminC

S. N.	LocalName	Aesthetic	Ecological	Economic
25	Avocado	Cultivated incourtyard	Evergreen	Ornamental, Fruitsedible
26	Babhul		Semiarid&arid regiontree	For tannin &gum Calico printing
27	Bahava	Cultivatedin garden	Deciduous	Barkfortannin,seeds medicinal
28	Bakneem	Cultivated ingarden	Evergreen	Ornamental
29	Bakul	Cultivatedin garden	Evergreen	Ornamental
30	BalsamTree	Cultivatedin Garden	Evergreen	Ornamental
31	BarbedosCherry	Cultivatedin Garden	Evergreen	Ornamental
32	Bartondi(P)		Evergreen	Rootsyielddye
33	Bartondic	Cultivatedin garden	Evergreen	FruitsMedicinal
34	Beheda		Deciduous	FruitsusedinTriphala churna
35	Bel		Deciduous	Leavesandfruits medicinal
36	BellBauhinia	Cultivatedin Garden	Evergreen	Ornamental
37	BenjaminTree	Cultivatedin Garden	Evergreen	Ornamental
38	Bhend	Garden& avenue	Evergreen	Fruitsyielddye
39	Bherlimad	Cultivatedin garden	Evergreenpalm	Plantpartsformultiple uses
40	Bhokar		Evergreen	Fruitsusedas medicine
41	Bhorsal		Deciduous	Medicinalplant
42	Bibba		Evergreen	Seedsusedformaking linen
43	Bilambi	Cultivatedin wadi	Evergreen	Fruitsarepickled
44	Bitti	Cultivated ingarden	Evergreen	Ornamental
45	Bivla		Evergreen	Timberyielding
46	Bondara		Deciduous	Timberyielding
47	Bor	Cultivatedin garden	Evergreen	Ornamentalplant

S. N.	LocalName	Aesthetic	Ecological	Economic
48	Bottlebrush	Garden &avenue	Evergreen	Ornamental
49	Bottlepalm	Garden& avenue	Evergreen	Avenuepalm
50	BrazilianPepper	Cultivatedin Garden	Evergreen	Ornamental
51	Calabashtree	Garden &avenue	Evergreen	Ornamentalplant
52	CassiaGrandis	Cultivatedin Garden	Evergreen	Ornamental
53	CassiaJavanica	Cultivatedin Garden	Evergreen	Ornamental
54	CassiaNodosa	Cultivated ingarden& avenue	Evergreen	Ornamental
55	Cassiarenigera	Cultivatedin Garden	Evergreen	Ornamental
56	Chanda	Garden& avenue	Deciduous	Ornamental
57	Chandan	Garden& avenue	Evergreen	YieldsSandalwoodOil
58	Chapha	Cultivatedin Garden	Evergreen	Ornamental
59	Chapha(a)	Cultivatedin garden	Deciduous	Ornamentalplant
60	Chapha(O)	Cultivatedin Garden	Evergreen	Ornamental
61	Chapha(T)	Cultivated ingarden	Deciduous	Ornamentalplant
62	CharcoalTree		Evergreen	Barkyieldfibresused for ropes
63	Chari	SmallTree	Deciduous	Avenuetree
64	Charoli	Avenue	Deciduous	Seedsedible
65	Chenduphul	Garden& avenue	Evergreen	Ornamental
66	Chiknelimbu	Garden& avenue	Evergreen	Fruitsedible
67	Chiku		Evergreen	Fruitsedible
68	ChinaiMendhi	Garden& avenue	Evergreen	Ornamental
69	Chinch	Garden& avenue	Evergreen	Podsedible,VitaminC
70	Chinesepalm	Garden	Evergreen	Ornamental

S. N.	LocalName	Aesthetic	Ecological	Economic
71	ChotaTaman	Garden &avenue	Evergreen	Ornamental
72	Christmastree	Cultivatedin garden	Evergreen	Ornamental
73	Cupressus	Cultivatedin garden	Evergreen	Ornamental
74	Cycas	Cultivated ingarden	Deciduous	Ornamental
75	Dalbergiapaniculata	Cultivatedin garden	Evergreen	Ornamental
76	Dalchini	Cultivatedin garden	Evergreen	Barkusedinflavoring eatables
77	Dalimb	Gardenplant	Evergreen	Fruitsareedible
78	Dandus		Deciduous	Timberyieldingtree
79	Datrang		Evergreen	Leavesascattlefodder
80	Deshibadam	Garden& avenue	Deciduous	Fruitsedible
81	DevBabhul	Cultivatedin gardens	Deciduous	Fruitsmedicinal
82	Dhaman		Evergreen	Fuelwood&timber
83	Dhatriphal	Garden& avenue	Evergreen	Ornamental
84	Dhavda	Garden& avenue	Deciduous	Ornamental
85	Dikemali	Garden& avenue	Evergreen	Ornamental
86	Dombeya	Garden &avenue	Evergreen	Ornamental
87	F.tsiela	Gardens& avenue	Evergreen	Ornamental
88	Fanpalm	Cultivatedin garden		
89	Ferntree	Garden &avenue	Evergreen	Ornamental
90	FicusNitida	Cultivatedin garden	Evergreen	Ornamental
91	Ficusparasitica	Garden& avenue	Evergreen	Avenue
92	Ficusvirens	Cultivatedin garden	Evergreen	
93	foxtailpalm	Garden& avenue	Evergreen	Ornamental

S. N.	LocalName	Aesthetic	Ecological	Economic
94	Ganapatytree	Cultivated ingarden	Evergreen	
95	Gela	Forestplant	Evergreen	Avenuetree
96	Giripushpa	Cultivatedin garden	Deciduous	Greenmanure
97	Gondni	Garden &avenue	Evergreen	Ornamental
98	GorakhChinch	Trunk oflargedia meter nearbase	Deciduous	Fruits medicinal,Kernels areeaten
99	GulabiJamb	Gardens& avenue	Semievergreen	Fruitsedible
100	Gulmohar	Gardens& avenue	Deciduous	Ornamental
101	H.brasilensis	Cultivatedin wadi	Evergreen	Sapisusedinmaking rubber
102	Haldu	Forestplant	Deciduous	Barkmedicinal
103	Hansoli	Forestplant	Evergreen	Avenuetree
104	Hirda	Garden& avenue	Deciduous	Fruitsuse inAyurved
105	Humb	Forestplant	Deciduous	Avenue
106	Idlimbu	Cultivatedin garden	Evergreen	Edible fruits
107	Indianrubbertree	Gardenplant	Evergreen	Timberyieldingtree
108	Ixoraarborea	Forestplant	Evergreen	Avenue
109	Ixorabrachiata	Forestplant	Evergreen	Avenue
110	Jaiphal	Cultivatedin garden	Evergreen	Fruitsmedicinal
111	Jamalgota	Cultivatedin garden	Evergreen	Seedsmedicinal
112	Jamb	Cultivatedin garden	Evergreen	Fruitsedible
113	Jambha	Cultivatedin garden	Deciduous	
114	Jambhul	Gardenplant	Evergreen	Fruits medicinal &edible
115	JungliBadam	Garden& avenue	Deciduous	Ornamental &avenue
116	Kadamb	Garden& avenue	Evergreen	Ornamental
117	Kadipatta	Garden &avenue	Evergreen	Ornamental

S. N.	LocalName	Aesthetic	Ecological	Economic
118	Kaduneem	Avenue	Semievergreen	All parts are usedmedicinally
119	Kahandol	Cultivatedin garden	Deciduous	Timberyielding
120	Kailashpati	Cultivatedin garden	Deciduous	Ornamental
121	Kajra	Forestplant	Evergreen	Seedsmedicinal
122	Kaju		Semideciduous	Nuts,avaluabledry fruit
123	Kakad	Garden& avenue	Deciduous	Fruitsedible
124	KalaKuda	Cultivated ingarden	Evergreen	Timber yielding,seedsmedicin al
125	Kalaumber		Evergreen	
126	Kalamb	Garden& avenue	Evergreen	Timberyieldingplant
127	Kanakchampa	Cultivated ingarden	Semideciduous	Timber yielding &ornamental
128	Kanchan	Garden& avenue	Evergreen	Ornamental
129	Kapur	Cultivatedin garden	Evergreen	Ornamental
130	Karambol	Cultivatedin wadi	Evergreen	Rawfruitspickledripe oneeaten
131	Karanj	Avenue	Deciduous	Fruitsare medicinal
132	Karmal	Cultivated ingarden	Evergreen	Raw fruits pickled,Ripe one eaten as desert
133	Karvat	Cultivated ingarden	Evergreen	Tannin yielding
134	Kashid	Garden& avenue	Evergreen	Ornamental
135	Katesavar		Deciduous	Tannin yielding
136	Kavas	Garden &avenue	Deciduous	Ornamentalplant
137	Kavath	Garden& avenue	Evergreen	Fruitsareedible
138	Kavtichapha	Garden& avenue	Evergreen	Ornamentalplant
139	Khair		Tree of arid &semiarid,Decid uous	Source of catechufrom heart woodmedicinal
140	Kharoti	Gardenplant	Evergreen	Timberyieldingplant

S. N.	LocalName	Aesthetic	Ecological	Economic
141	Khaya	Gardenplant	Evergreen	Timberyieldingplant
142	Khejdi		Evergreen	Branchesused as toothbrush
143	Khirni	Garden& avenue	Evergreen	Fruitsedible
144	Kinai	Garden &avenue	Deciduous	Avenue
145	Kleinhovia	Garden& avenue	Deciduous	Avenue
146	Kokam	Garden& avenue	Evergreen	Fruitbutter medicinal
147	Kuda	Cultivated ingarden	Evergreen	Leaves used asmedicine
148	Kumb	Forestplant	Evergreen	Avenue
149	Kumkum	Cultivatedin garden	Semideciduous	Seedusedfor obtainingdye
150	Kunti	Cultivated ingarden	Evergreen	Ornamental
151	Kusum	Forestplant	Deciduous	Avenue
152	Kydiacalycina	Forestplant	Deciduous	Avenue
153	Lalchapha	Garden& avenue	Deciduous	Ornamentalplant
154	Lal Jamb	Cultivatedin orchard	Deciduous	Cultivatedforitsfruits
155	Lavang	Cultivatedin garden	Evergreen	Medicinalplant
156	LaxmiTaru	Garden &avenue	Evergreen	Ornamental
157	Lettuce tree	Cultivatedin garden	Evergreen	Ornamentalplant
158	Limbu	Cultivatedin garden	Evergreen	Squash,Sharbat& VitaminC
159	Litchi	Cultivated inorchard	Evergreen	Fruitsedible
160	Litsea	Forestplant	Deciduous	Avenue
161	Lokhandi	Cultivatedin garden	Evergreen	Ornamentaltree
162	LongLeafedFig	Garden &avenue	Evergreen	Ornamental
163	Madhucalongifolia	Forestplant	Deciduous	Fruitusein medicine
164	Maharukh	Avenue	Deciduous	Woodusedfor various purposes

S. N.	LocalName	Aesthetic	Ecological	Economic
165	Mahogani	Cultivated ingarden	Evergreen	Timberyieldingplant
166	Mahua	Garden	Deciduous	Timberyielding
167	Mamphal	Cultivatedin garden	Evergreen	Fruitsedible
168	Markhamia	Garden &avenue	Deciduous	Ornamental
169	Mayurpankhi	Cultivatedin garden	Evergreen	Ornamental
170	Moglierand	Cultivatedin garden	Deciduous	Seedsmedicinalbio dieselplant
171	Mosambi	Cultivated infarm	Evergreen	Edible fruits
172	Mothakarmal	Cultivatedin garden	Deciduous	
173	Nana	Cultivatedin garden	Evergreen	
174	Naral	Avenue	Evergreenpalm	Allpartsare economicallyuseful
175	Narikel	Garden& avenue	Deciduous	Ornamental & roadsideplant
176	Naringi	Gardens& avenue	Evergreen	Fruitsareedible
177	Nilgiri	Gardens& avenue	Evergreen	Volatile oil,paper industry
178	Nilmohar	Gardens& avenue	Deciduous	Ornamental
179	Nirphanas	Cultivatedin garden	Evergreen	Fruitedibleafter boiling
180	Otamb	Cultivatedin garden	Evergreen	Ornamental
181	Padal	Gardens &avenue	Evergreen	Rootsmedicinal
182	Palas		Deciduous	Flowers&seeds medicinal
183	Pandharakhair		Deciduous	
184	Pangara	Beautifu Iflowers, avenue	Deciduous	Timber yield ,barkyieldfibre
185	Papanas	Cultivatedin garden	Evergreen	Edible fruits
186	Parijatak	Cultivatedin garden	Semievergreen	Medicinal,Ornamental

S. N.	LocalName	Aesthetic	Ecological	Economic
187	Payar	Forestplant	Deciduous	Ornamentalplant
188	Pendri	Cultivatedin garden	Evergreen	Ornamentalplant
189	Peru	Cultivatedin garden	Evergreen	Fruitsedible
190	Petari	Cultivated ingarden	Evergreen	Timber yielding,rootsmedicina lly
191	Phalsa	Cultivatedin garden	Evergreen	Fruitsareused in makingkala Khata
192	Phanas	Cultivatedin courtyard	Evergreen	Deliciousfleshy pericarpeaten
193	Phoenixroebelenii	Gardens &avenue	Evergreen	Ornamental
194	Pichkari	Cultivatedin garden	Semideciduous	Ornamentalbark medicinal
195	Pimpal	Avenue	Deciduous	Ornamental
196	PinkTabebuia	Gardens &avenue	Deciduous	Avenue
197	Pipli		Evergreen	Ornamental
198	Putranjiva	Garden& avenue	Evergreen	Ornamentalplant
199	Raiavla	Cultivated ingarden	Deciduous	Edible fruits
200	Raintree	Garden& avenue	Evergreen	Wood astimber
201	Raktachandan	Cultivatedin garden	Evergreen	Medicinalplant
202	Ramphal	Cultivated ingarden	Small evergreentree	Wood astimber
203	Ranchiku	Cultivatedin garden	Evergreen	
204	Ratangunj	Ornamental	Deciduous	Ornamental
205	Ritha		Evergreen	Fruits are usedmedicinally
206	Rudraksha	Garden &avenue	Evergreen	Fruits are beaded &worn by Saints& Sanyasis
207	Sag	Social forestryplant	Deciduous	Timberyieldingplant
208	Samudraphal	Garden &avenue	Evergreen	Ornamentalplant
209	Santra	Cultivatedin orchard	Deciduous	Cultivatedforitsfruits

S. N.	LocalName	Aesthetic	Ecological	Economic
210	Saptparni	Garden &avenue	Evergreen	Barkmedicinal
211	Sausagetree	Garden& avenue	Evergreen	Ornamental
212	Savar	Garden& avenue	Deciduous	Ornamentalplant
213	Scarletcordia	Cultivated ingarden	Evergreen	Ornamental
214	Shami	Garden& avenue	Evergreen	Avenue
215	Shankasur	Cultivatedin garden	Evergreen	Ornamental
216	Shemat		Deciduous	Timber
217	Shendri	Cultivatedin garden	Evergreen	SeedsyieldsArnatto Dye
218	Sher	Cultivatedin garden	Evergreen	Medicinalplant
219	Shevga	Cultivatedin wadi	Evergreen	Medicinalplant
220	Shindi	Garden& avenue	Evergreen	Toddyfrom plantsap
221	Shirish	Avenue	Deciduous	Woodexcellent for furniture
222	Shivan	Cultivatedin garden	Semideciduous	Timber& Medicinal plant
223	Silveroak	Garden& avenue	Evergreen	Timberyieldingplant
224	Singapurcherry		Evergreen	Fruitsedible
225	Sisam	Avenue	Deciduous	Timberyieldingtree
226	Sisvi	Garden& avenue	Deciduous	Timberyieldingtree
227	Sitaphal	Cultivatedin courtyard	Evergreen	Fruitswith flavoured,sweetflesh
228	SmallLeafMahogany	Garden& avenue	Evergreen	Timberyieldingplant
229	Sonchapha	Cultivatedin garden	Evergreen	Ornamental
230	Sonmohar	Garden& avenue	Evergreen	Ornamental
231	StarApple Tree	Garden& avenue	Evergreen	Ornamental
232	Sterculiaguttata	Cultivatedin garden	Deciduous	

S. N.	LocalName	Aesthetic	Ecological	Economic
233	Subabhul		Evergreen	Fuelwood
234	Supari	Ornamental, avenue	Evergreenpalm	Ediblenutsas masticatory
235	Surangi	Garden& avenue	Evergreen	Ornamental
236	Suru	Gardens andsea coast	Sand-binder, checkserosion	Wood astimber
237	T.argentea	Cultivatedin garden	Deciduous	Ornamental
238	TabebuiaRosea	Cultivatedin garden	Deciduous	Ornamental
239	Tabernaemontanahey n	Cultivated ingarden	Deciduous	Ornamental
240	Tad		Tallevergreenpalm	Fruitsedible
241	Tamalpatra	Cultivatedin garden	Evergreen	Leavesascondiment
242	Taman	Garden &avenue	Deciduous	Ornamental
243	TambadaKuda	Forestplant	Deciduous	
244	Tembhurni	Garden& avenue	Evergreen	Ornamental
245	Tendu	Forestplant	Deciduous	Leafuse in Bidi
246	Tetu	Cultivatedin garden	Ornamentalplant	Medicinal
247	Tuti	Cultivatedin garden	Evergreen	Fruitsedible
248	Umber	Gardenplant	Evergreen	Medicinalplant
249	Umbrellatree	Umbrellalike leafarrangem ent	Evergreen	Medicinalplant
250	Undi	Cultivatedin garden	Evergreen	Ornamental
251	Vad	Garden& avenue	Evergreen	Latex,bark,leaves medicinal
252	Vaivarna	Garden& avenue	Deciduous	Medicinalplant
253	Varas	Garden& avenue	Deciduous	Timberyieldingplant
254	Vavla	Garden &avenue	Deciduous	Timberyieldingplant
255	VilayatiBabhul	Potential avenue	Largephyllode	Forenergyplantation

S. N.	LocalName	Aesthetic	Ecological	Economic
256	Vilayatichinch	Garden &avenue	Evergreen	Fruits edible, hedgeplant
257	VilayatiKikar	Garden& avenue	Evergreen	Ornamental
258	Yellowsilkcottont	Garden& avenue	Deciduous	Ornamental
259	Unidentified			

S. N.	Annexure3:NativeTrees S. N. TreeName BotanicalName Family						
1	Supari	ArecacatechuLinn.	Arecaceae				
2	Naral	CocosnuciferaLinn.	Arecaceae				
3	Kala umber	FicushispidaLinn.f.	Moraceae				
4	Amba	MangiferaindicaLinn.	Anacardiaceae				
5	Kharoti	StreblusasperLour.	Moraceae				
6	Shevga	MoringapterigospermaGaertn.	Moringaceae				
7	Asupalav(D)	Polyalthialongifoliavar.pendula (Sonn.)Thw.	Annonaceae				
8	Tad	BorassusflabelliferLinn.	Arecaceae				
9	Dhatriphal	Barringtoniaacutangula(Linn.) Gaertn.	Lecythidaceae				
10	Bhend	<i>Thespesiapopulnea</i> (Linn.)Sol.ex Cor.	Malvaceae				
11	Karanj	Pongamiapinnata(Linn.)Pierre	Fabaceae				
12	Phanas	ArtocarpusheterophyllusLamk.	Moraceae				
13	Kaduneem	Azadirachtaindica(Linn.)A.Juss.	Meliaceae				
14	Katesavar	BombaxceibaLinn.	Bombacaceae				
15	Shindi	Phoenixsylvestris(Linn.)Roxb.	Arecaceae				
16	Akashneem	MillingtoniahortensisLinn.f.	Bignoniaceae				
17	Jambhul	Syzygiumcuminii(Linn.)Skeels	Myrtaceae				
18	Bherlimad	CaryotaurensLinn.	Arecaceae				
19	Kadipatta	MurrayaKoenigii	Rutaceae				
20	Umber	FicusracemosaLinn.	Moraceae				
21	Dhaman	GrewiatiliaefoliaVahl.	Tiliaceae				
22	Asana	Brideliaretusa(Linn.)Spreng.	Euphorbiaceae				
23	Sonmohar	Peltophorumpterocarpum(DC.) Bk.exHyn	Caesalpiniaceae				
24	Asupalav (S)	Polyalthialongifolia(Sonn.)Thw.	Annonaceae				
25	Sonchapha	MichelliachampacaLinn.	Magnoliaceae				
26	Ankul	<i>Alangiumsalvifolium</i> (Linn.f.) Wangerin	Alangiaceae				
27	Bhokar	CordiadichotomaForst.f.	Boraginaceae				
28	Ambada	Spondiaspinnata(Linn.f.)Kurz	Anacardiaceae				
29	Otamb	ArtocarpuslakoochaRoxb.	Moraceae				
30	Rai Avla	CiccaacidaLinn.	Euphorbiaceae				
31	Kakad	GarugapinnataRoxb.	Burseraceae				
32	Vavla	Holoptelaintegrifolia(Roxb.)Planch	Urticaceae				
33	Apta	BauhiniaracemosaLamk.	Caesalpiniaceae				
34	Saptparni	Alstoniascholaris(Linn.)R.Br.	Apocynaceae				
35	Tuti	MorusalbaLinn.	Moraceae				

Annexure3:NativeTrees

S. N.	TreeName	BotanicalName	Famil y
36	Bartondi(P)	MorindapubesenceSm.	Rubiaceae
37	Pimpal	FicusreligiosaLinn.	Moraceae
38	Petari	TrewianudifloraLinn.	Euphorbiaceae
39	Shemat	Lanneacoromandelica(Houtt.) Merrill	Anacardiaceae
40	Kuda	Wrightiatinctoria(Roxb.)R.Br.	Apocynaceae
41	JungliBadam	SterculiafoetidaLinn.	Sterculiaceae
42	Ain	TerminaliacrenulataRoth.	Combretaceae
43	Kumkum	Mallotusphilipinensis(Lamk.) MuellArg.	Euphorbiaceae
44	Tetu	Oroxylumindicum(Linn.)Vent.	Bignoniaceae
45	Vad	FicusbenghalensisLinn.	Moraceae
46	Pandharakhair	AcaciaferrugineaDC.	Mimosaceae
47	Khair	Acaciacatechuoides(Roxb.)Benth.	Mimosaceae
48	Palas	Buteamonosperma(Lamk.) Kuntze	Fabaceae
49	Parijatak	Nyctanthusarbor-tristisLinn.	Oleaceae
50	Lokhandi	IxoraparvifloraLamk.	Rubiaceae
51	Pangara	Erythrinavariegatavarorientalis (Linn.)Merrill	Fabaceae
52	Avla	EmblicaofficinalisGaertn.	Euphorbiaceae
53	Beheda	Terminaliabellirica(Gaertn.)Roxb.	Combretaceae
54	Moha	MadhucaindicaGmel.	Sapotaceae
55	Shivan	GmelinaarboreaRoxb.	Verbenaceae
56	Bahava	CassiafistulaLinn.	Caesalpiniaceae
57	Bel	Aeglemarmelos(Linn.)Correa	Rutaceae
58	Bivla	PterocarpusmarsupiumRoxb.	Fabaceae
59	Atrun	FlacourtiamontanaGraham	Flacourtiaceae
60	Arjun	Terminaliaarjuna(Roxb.)Wt&Arn.	Combretaceae
61	Ritha	SapindusemarginatusVahl.	Sapindaceae
62	Vaivarna	CrataevatapiaLinn.	Capparidaceae
63	Sisam	DalbergiasissooRoxb.ex.DC.	Fabaceae
64	Kahandol	SterculiaurensRoxb.	Sterculiaceae
65	Humb	Milliusatomentosa(Roxb.)Sinclair	Annonaceae
66	Bakul	MimusopselengiLinn.	Sapotaceae
67	Khirni	Manilkarahexandra(Roxb.)Dubard	Sapotaceae
68	Shirish	Albizzialebbeck(Linn.)Willd.	Mimosaceae
69	Chari	CaseariaellipticaWilld.	Flacourtiaceae
70	Tamalpatra	<i>Cinnamomumtamala</i> Nees& Eberm.	Lauraceae
71	Putranjiva	Drypetesroxburghii(Wall.)Hurus.	Euphorbiaceae
72	Nirphanas	ArtocarpusincisaLinn.f.	Moraceae

S. N.	TreeName	BotanicalName	Famil y
73	Kadamb	Neolamarkianacadamba(Roxb.) Bosser.	Rubiaceae
74	Kokam	Garciniaindica(Thou.)Chois.	Clusiaceae
75	Samudraphal	Barringtoniaasiatica(Linn.)Kurz.	Lecythidaceae
76	Kanakchampa	Pterospermumacerifolium(Gaertn.) Willd.	Sterculiaceae
77	Taman	Lagerstroemiaspeciosa(Linn.)Pers	Lythraceae
78	Kalamb	Mitragynaparvifolia(Roxb.)Korth	Rubiaceae
79	Kumb	CareyaarboreaRoxb.	Lecythidaceae
80	Alu	MeynaspinosaRoxb.exLink	Rubiaceae
81	Haldu	Haldiniacordifolia(Roxb.)Ridsdale	Rubiaceae
82	Kala Kuda	Holarrhenaantidysenterica(Roth)A. DC.Kurchi	Apocynaceae
83	Bibba	SemecarpusanacardiumLinn.f.	Anacardiaceae
84	Tendu	DiospyrosmelanoxylonRoxb.	Ebenaceae
85	Dev Babhul	Acaciafarnesiana(Linn.)Willd.	Mimosaceae
86	Dalchini	Cinnamomumverum	Lauraceae
87	F tsiela	FicustsielaRoxb.	Moraceae
88	Varas	Heterophragma quadriloculare(Roxb.)K.Schum.	Bignoniaceae
89	Dandus	DalbergialanceolariaLinn.f.	Fabaceae
90	Surangi	MammealongifoliaPlanch.&Triana	Clusiaceae
91	Kavas	Firmianacolorata(Roxb.)Br.	Sterculiaceae
92	Mahogani	SwetiniamacrophyllaKing	Meliaceae
93	Padal	Stereospermumchelonoides(Linn.f.) DC.	Bignoniaceae
94	Kusum	Schleicheriaoleosa(Lour.)Oken	Sapindaceae
95	Chandan	SantalumalbumLinn.	Santalaceae
96	Datrang	EhretialaevisRoxb.	Ehretiaceae
97	Chanda	MacarangapeltataMuellArg.	Euphorbiaceae
98	Ixorabrachiata	IxorabrachiataRoxb.exDC	Rubiaceae
99	Karvat	FicusaperimaRoxb.	Moraceae
100	Ashok	Saracaasoka(Roxb.)deWillde	Caesalpiniaceae
101	Sisvi	DalbergialatifoliaRoxb.	Fabaceae
102	Madhucalongifolia	Madhucalongifoliavar latifolia(Koenig)McBride	Sapotaceae
103	ChinaiMendhi	LagerstroemiaindicaLinn.	Lythraceae
104	Jaiphal	MyristicafragransLinn.	Myristicaceae
105	Asupalav(M)	Polyalthialongifolia(Sonn.)Thw. varangustifolia	Annonaceae
106	Dalbergiapaniculata	DalbergiapaniculataRoxb.	Fabaceae
107	Bhorsal	Hymenodictyonorixense(Roxb.) Mabberley	Rubiaceae

S. N.	TreeName	BotanicalName	Famil y
108	Kavath	Feronialimonia(Linn.)Swingle	Rutaceae
109	Dikemali	GardeniaresiniferaRoth	Rubiaceae
110	Karmal	DilleniaindicaLinn.	Dilleneaceae
111	Shami	Prosopiscineraria(Linn.)Druce	Mimosaceae
112	Payar	Ficusarnottiana(Miq.)Miq.	Moraceae
113	Nana	LagerstroemiaparvifloraRoxb.	Lythraceae
114	Jambha	<i>Xyliaxylocarpa</i> (Roxb.)Taub.	Mimosaceae
115	Charoli	BuchananialanzenSpreng.	Anacardiaceae
116	Phalsa	GrewiaasiaticaLinn.	Tiliaceae
117	ChotaTaman	LagerstroemiathoreliGagnepin	Lythraceae
118	Kajra	Strychnousnux-vomicaLinn.	Loganiaceae
119	Tembhurni	Diospyrosmalabarica(Desr.)Kostel	Ebenaceae
120	Rudraksha	Elaeocarpussphaericus(Gaertn)K Schum	Elaeocarpaceae
121	Litsea	Litseainvolucrata(Retz.)Almeida	Lauraceae
122	Pendri	Catunaregamuliginosa(Retz.) Sivaranjan	Rubiaceae
123	Pipli	FicusinfectoriaRoxb.	Moraceae
124	Tambada Kuda	<i>Wrightiaarborea</i> (Dennst.) Mabberley	Apocynaceae
125	Bondara	LagerstroemialanceolataWall.	Lythraceae
126	Ficusparasitica	FicusparasiticaKoen.exWilld	Moraceae
127	Gela	Catunaregamspinosa(Thunb.) Tiruveng	Rubiaceae
128	Hansoli	MicrocospaniculataLinn.	Tiliaceae
129	Ixoraarborea	IxorapavettaAndrews	Rubiaceae
130	Raktachandan	PterocarpussantalinusLinn.F.	Fabaceae
131	Tabernaemontana	<i>Ervatamiaalternifolia</i> (Linn.) Almeida	Apocynaceae
132	Yellowsilkcottontree	Cochlospermumreligiosum(Linn.) Alston	Cochlospermaceae
133	Chiknelimbu	Triphasiatrifolia(Burm.f.)Wils.	Rutaceae
134	Kapur	Cinnamomumcamphora(L.)Sieb.	Lauraceae
135	Acacialeucophloea	Acacialeucophloea(Roxb.)Willd.	Mimosaceae
136	Dhavda	Anogeisuslatifolia(Roxb.ExDC.) Guillemin&Perottet	Combretaceae
137	Ficus Nitida	FicusnitidaThunb.	Moraceae
138	Hirda	TerminaliachebulaRetz.	Combretaceae
139	Kydiacalycina	KydiacalycinaRoxb.	Malvaceae
140	Lavang	Syzygiumaromaticum(Linn.) Merrill&Perry	Myrtaceae

S. N.	BotanicalNames	Family	CommonNam	Pollutant
			e	
1	Acacianilotica	Fabaceae	Babhul	SO2, Flyash
2	Aeglemarmelos	Rutaceae	Bel	SPM, SO2, NO2
3	Alstoniascholaris	Apocynaceae	Saptparni	SPM, SO2, NO2
4	Artocarpusheterophyllus	Moraceae	Phanas	SPM, SO2, NO2
5	Azadirachtaindica	Meliaceae	Neem	SO2
6	Cassiasiamea	Fabaceae	Kashid	SPM,SO2
7	Cordiadichotoma	Boraginaceae	Bhokar	SPM
8	Dalbergiasissoo	Fabaceae	Sisam	SO2
9	Ficusbenghalensis	Moraceae	Vad	SPM, SO2, NO2
10	Ficusreligiosa	Moraceae	Pimpal	SPM, SO2, NO2
11	Lagerstroemiaspeciosa	Lytraceace	Taman	Dust
12	Mangiferaindica	Anacardiacea e	Amba	SPM,NO2
13	Mimusopselengi	Sapotaceae	Bakul	SPM, SO2, NO2
14	Peltophorumpterocarpum	Fabaceae	Sonmohar	SPM
15	Phoenixsylvestris	Arecaceae	Shindi	SPM
16	Pithecolobiumdulce	Fabaceae	Vilayatichinch	SO2
17	Plumeriaalba	Apocynaceae	Chapha	SO2
18	Saracaasoka	Fabaceae	Ashok	Dust
19	Sesbaniasesban	Fabaceae	Agasti	SO2
20	Tamarindusindica	Fabaceae	Chinch	SPM, SO2, NO2

Annexure4:TreespeciessuggestedforRoadsideandIndustrialPremises

Annexure5: I reespeciessuitableforPark				
S. N.	BotanicalNames	Family	CommonName	
1	Albizialebbeck	Fabaceae	Shirish	
2	Buteamonosperma	Fabaceae	Palas	
3	Careyaarborea	Lecythidaceae	Kumbha	
4	Cassiafistula	Fabaceae	Bhava	
5	Couropitaguianensis	Lecythidaceae	Kailaspati	
6	Dalbergialanceolaria	Fabaceae	Dandus	
7	Dilleniapentagyna	Dilleniacea	Karmal	
8	Gardeniajasminoides	Rubiaceae	Anant	
9	Meliaazardirach	Meliaceae	Bakneem	
10	Millingtoniahortensis	Bignoniaceae	Akashneem	
11	Mimusopselengi	Sapotaceae	Bakul	
12	Nyctanthesarbor-tristis	Oleaceae	Praijatak	
13	Saracaasoka	Fabaceae	Ashok	
14	Thespesiapopulnea	Malvaceae	Bhend	
h				

Annexure5:TreespeciessuitableforPark

$\label{eq:Annexure6} Annexure6: Tree species suitable for Government and Private Premises$

S. N.	BotanicalNames	Family	LocalName
1	Aphanomyxispolystachy	Meliaceae	Rohitak
	а		
2	Artocarpusheterophyllus	Moraceae	Phanas
3	Dilleniapentagyna	Dilleniaceae	Karmal
4	Diospyrosmelanoxylon	Ebenaceae	Tendu
5	Drypetesroxburghii	Euphorbiacea	Putranjiva
		е	
6	Ficusbenghalensis	Moraceae	Vad
7	Ficus elastica	Moraceae	IndianRubberTree
8	Ficusreligiosa	Moraceae	Pimpal
9	Holopteliaintegrifolia	Ulmaceae	Vavla
10	Madhucalongifolia	Sapotaceae	Mahua
11	Mammeasuriga	Clusiaceae	Surangi
12	Mangiferaindica	Anacardiacea	Amba
		е	
13	Manilkarahexandra	Sapotaceae	Khirni
14	Schleicheraoleosa	Sapindaceae	Kusum
15	Syzigiumcumini	Myrtaceae	Jambul
16	Terminaliabellerica	Combretacea	Beheda
		е	
17	Terminaliachebula	Combretacea	Chebula
		е	



Dy. Commissioner

Ahmednagar Corporation, Ahmednagar